

+NOTICE!!

These documents have been scanned!

Do not place un-scanned documents beneath this notice!

Do not remove this notice from this file!

GPO Jacket No. 560-102
Print Order 61540
Rise Business Services, LLC
Job=AZ15 12:00:00 AM



Box Number= AZ15175



Claim Begin-End: AMC454362-AMC454371

1 Initial Receipt



AZ15175-24

AMC454802-AMC454539

United States Department of the Interior
Bureau of Land Management
 DIV OF LANDS, MINRLS & ENERGY
 ONE N CENTRAL AVE
 PHOENIX, AZ 85004 -4427
 Phone: 602-417-9200

Receipt

No: 4425194

Transaction #: 4544323	
Date of Transaction: 04/15/2019	
CUSTOMER:	
SUMMIT MINERALS PARTNERSHIP 3460 ELIOT ST DENVER, CO 80211-3247 US	



LINE #	QTY	DESCRIPTION	REMARKS	UNIT PRICE	TOTAL
1	10.00	LOCATABLE MINERALS / MINING CLAIMS-NEW, UNADJUD, ONE OR MORE AUTH NOS / NEW MINING CLAIM PROCESSING FEE CASES: AMC454362/\$20.00, AMC454363/\$20.00, AMC454364/\$20.00, AMC454365/\$20.00, AMC454366/\$20.00, AMC454367/\$20.00, AMC454368/\$20.00, AMC454369/\$20.00, AMC454370/\$20.00, AMC454371/\$20.00		- n/a -	200.00
2	10.00	LOCATABLE MINERALS / MINING CLAIMS-NEW, UNADJUD, ONE OR MORE AUTH NOS / NEW MINING CLAIMS LOCATION FEE CASES: AMC454362/\$37.00, AMC454363/\$37.00, AMC454364/\$37.00, AMC454365/\$37.00, AMC454366/\$37.00, AMC454367/\$37.00, AMC454368/\$37.00, AMC454369/\$37.00, AMC454370/\$37.00, AMC454371/\$37.00		- n/a -	370.00
3	10.00	LOCATABLE MINERALS / MINING CLAIMS-NEW, UNADJUD, ONE OR MORE AUTH NOS / NEW MINING CLAIMS MAINTENANCE FEE CASES: AMC454362/\$155.00, AMC454363/\$155.00, AMC454364/\$155.00, AMC454365/\$155.00, AMC454366/\$155.00, AMC454367/\$155.00, AMC454368/\$155.00, AMC454369/\$155.00, AMC454370/\$155.00, AMC454371/\$155.00		- n/a -	1550.00
TOTAL:					\$2,120.00

PAYMENT INFORMATION

NOTE: Items will appear on credit card statement as "Bureau of Land Mgmt CO".				
1	AMOUNT:	2120.00	POSTMARKED:	N/A
	TYPE:	CREDIT CARD	RECEIVED:	04/15/2019
	NAME:	SUMMIT MINERALS PARTNERSHIP 3460 ELIOT ST DENVER CO 80211-3247 US		
	CARD NO:	XXXXXXXXXXXX3329	AUTH CODE:	06074C
	NAME ON CARD:	GREGORY A HAHN		
	SIGNATURE:			

REMARKS

This receipt was generated by the automated BLM Collections and Billing System and is a paper representation of a portion of the official electronic record contained therein.

NOTICE!!

These documents have been scanned!

Do not place un-scanned documents beneath this notice!

Do not remove this notice from this file!

GPO Jacket No. 560-102
Print Order 61540
Rise Business Services, LLC
Job=AZ15 12:00:00 AM



Box Number= AZ15175



Claim Begin-End: AMC454362-AMC454371

2 Correspondence



AZ15175-24 AMC454802-AMC454539

**NO
DOCUMENTS
FOUND**

NO DOCUMENTS FOUND
NO DOCUMENTS FOUND

NOTICE!!

These documents have been scanned!

Do not place un-scanned documents beneath this notice!

Do not remove this notice from this file!

GPO Jacket No. 560-102
Print Order 61540
Rise Business Services, LLC
Job=AZ15 12:00:00 AM



Box Number= AZ15175



Claim Begin-End: AMC454362-AMC454371

3 Transfers



AZ15175-24

AMC454802-AMC454539

**NO
DOCUMENTS
FOUND**

NO DOCUMENTS FOUND
NO DOCUMENTS FOUND

NOTICE!!

These documents have been scanned!

Do not place un-scanned documents beneath this notice!

Do not remove this notice from this file!

GPO Jacket No. 560-102
Print Order 61540
Rise Business Services, LLC
Job=AZ15 12:00:00 AM



Box Number= AZ15175



Claim Begin-End: AMC454362-AMC454371

4 Annual Filings



AZ15175-24 AMC454802-AMC454539

AMC 454362

August 23, 2019

US Bureau of Land Management
Arizona State Office
One North Central Avenue Suite 800
Phoenix, AZ 85004-4427

Re: Payment of Maintenance Fees – NEW RAT Claims – 10 claims

Payment in the amount of \$1650.00 is being made on the NEW RAT 1-10 claims. This represents payment of the 2020 Federal claim maintenance fees for 10 lode mining claims located in Graham County, Arizona (10 claims @\$165 per claim).

The name and address of the owner is:

Summit Minerals Partnership
John Nelson, General Partner
3460 Eliot St.
Denver, Colorado 80211-3247

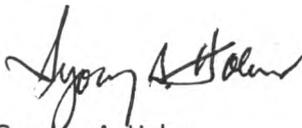
The name and address of the lessee is:

Arizona Silver Exploration US, Inc.
P.O. Box 2428
Cortaro, AZ 85652

RECEIVED
BLM ARIZONA STATE OFFICE
2019 AUG 28 A 10:25
PHOENIX, ARIZONA

If you have any questions, please call me at the number below:

Sincerely,



Gregory A. Hahn
President
Arizona Silver Exploration US, Inc.
P.O. Box 2428
Cortaro, AZ 85652
720-244-2022 (cell)

NO. OF CLAIMS 10
AMOUNT 1650
RECEIPT NO. 4545565
INIT. DER

** BLM-ASO**

ENTERED
SEP 03 2019
BY: PM

NEW RAT Unpatented Lode Mining Claims

<u>Claim Number</u>	<u>BLM Serial Number</u>	<u>Graham County No.</u>	<u>Recording Date</u>
New Rat #1	AMC454362	2019-01540	4/11/2019
New Rat #2	AMC454363	2019-01541	4/11/2019
New Rat #3	AMC454364	2019-01542	4/11/2019
New Rat #4	AMC454365	2019-01543	4/11/2019
New Rat #5	AMC454366	2019-01544	4/11/2019
New Rat #6	AMC454367	2019-01545	4/11/2019
New Rat #7	AMC454368	2019-01546	4/11/2019
New Rat #8	AMC454369	2019-01547	4/11/2019
New Rat #9	AMC454370	2019-01548	4/11/2019
New Rat #10	AMC454371	2019-01549	4/11/2019

RECEIVED
BLM AND STATE OFFICE
2019 AUG 28 A 10:25
PHOENIX, ARIZONA

United States Department of the Interior
Bureau of Land Management
 DIV OF LANDS, MINRLS & ENERGY
 ONE N CENTRAL AVE
 PHOENIX, AZ 85004 -4427
 Phone: 602-417-9200

Receipt	
No:	4545565

Transaction #: 4666561
Date of Transaction: 08/28/2019

CUSTOMER:	
SUMMIT MINERALS PARTNERSHIP	
3460 ELIOT ST	
DENVER, CO 80211-3247 US	

LINE #	QTY	DESCRIPTION	REMARKS	UNIT PRICE	TOTAL
1	1.00	LOCATABLE MINERALS / MINING CLAIMS- NOT NEW-UNADJUD, ONE AUTH NO. ONLY / MINING CLAIM MONEY RECEIVED CASES: AMC454362/\$1650.00	2020 MAINT/10	- n/a -	1650.00
TOTAL:					\$1,650.00

PAYMENT INFORMATION			
NOTE: Items will appear on credit card statement as "Bureau of Land Mgmt CO".			
1	AMOUNT:	1650.00	POSTMARKED: N/A
	TYPE:	CREDIT CARD	RECEIVED: 08/28/2019
	NAME:	SUMMIT MINERALS PARTNERSHIP 3460 ELIOT ST DENVER CO 80211-3247 US	
	CARD NO:	XXXXXXXXXXXX3329	AUTH CODE: 00998C
	NAME ON CARD:	GREGORY A HAHN	
	SIGNATURE:		

REMARKS

This receipt was generated by the automated BLM Collections and Billing System and is a paper representation of a portion of the official electronic record contained therein.

NOTICE!!

These documents have been scanned!

Do not place un-scanned documents beneath this notice!

Do not remove this notice from this file!

GPO Jacket No. 560-102
Print Order 61540
Rise Business Services, LLC
Job=AZ15 12:00:00 AM



Box Number= AZ15175



Claim Begin-End: AMC454362-AMC454371

5 Miscellaneous



AZ15175-24

AMC454802-AMC454539

**NO
DOCUMENTS
FOUND**

NO DOCUMENTS FOUND
NO DOCUMENTS FOUND

NOTICE!!

These documents have been scanned!

Do not place un-scanned documents beneath this notice!

Do not remove this notice from this file!

GPO Jacket No. 560-102
Print Order 61540
Rise Business Services, LLC
Job=AZ15 12:00:00 AM



Box Number= AZ15175



Claim Begin-End: AMC454362-AMC454371

6 Location Notices-Amendments and Supporting Documents



AZ15175-24 AMC454802-AMC454539

MINING CLAIM STATUS REPORT

Data Entered: 5-1-19 / 5/1/2019

MTP Checked By: me
GEO Checked By: me

LEAD SERIAL NUMBER: AMC 454362 thru AMC 454371

NUMBER OF CLAIMS & TYPE:

- 10 LODE
- PLACER
- ASSOCIATION PLACER
- MILL SITE
- TUNNEL SITE

CHARGES:

Processing Fee @ \$20 = \$ 200
 Location Fee @ \$37 = \$ 370
 Maintenance Fee @ \$155 = \$ 1,550
 Add'l Maint Fee for Assoc Placer = \$ _____
SUBTOTAL \$ _____
 Other Fees \$ _____
 Other Fees \$ _____
TOTAL \$ 2,120

TOTAL ACREAGE: _____ Per Claim
(Placer Only)

NUMBER OF LOCATORS: _____

DOCUMENTS RECEIVED VIA: Over-the-Counter Mail TIMELY FILED: Yes No

LEGAL DESCRIPTION: T 11S R 26E SEC 18, 19, 24
 T 11S R 25E SEC 13
 T _____ R _____ SEC _____
 T _____ R _____ SEC _____
 T _____ R _____ SEC _____

BLM FOREST SERVICE WILDERNESS AREA SUBJ TO PL 359: Yes No

SPLIT ESTATE: N/A SX PX OTHER
SRHA Was proper Notice filed if located on SHRA Land? Yes No

RECONVEYED MINERALS ON BLM LAND REQUIRE OPENING ORDER FROM 1944 TO 1993:
Open to Entry On _____ N/A

COMMENTS/STATUS: VOID PARTIALLY VOID PVT MINERALS WITHDRAWN LANDS
OTHER

AMC 454362

Claimant acknowledges that portions of the following claim(s) site(s) may be void or voidable.

Printed Name of Claimant _____ Signature of Claimant _____

*****FINAL ADJUDICATION*****

DATE _____ INITIALS _____

LOCATION NOTICE FOR LODE MINING CLAIM

Amendment BLM Serial # _____

NOTICE IS HEREBY GIVEN that the NEW RAT# 1

_____ lode mining claim has been located

by SUMMIT MINERALS PARTNERSHIP whose current mailing address is 3460 ELIOT ST.

DENVER, CO 80211-3247

RECEIVED
BLM AZ STATE OFFICE
2019 APR 15 A 11:21
PHOENIX, ARIZONA
BLM
Date
Stamp

The general course of this claim is EAST-WEST and it is situated in GRAHAM

County, Arizona. This claim is 1500 feet in length and 600 feet in width.

20 Total Claim Acreage. This claim runs from the location monument on which this location notice is posted on the centerline of the claim approximately 1490 feet in a WEST direction to the WEST end line and 10 feet in a EAST direction to the EAST end line. This claim is marked by six monuments, one at each corner and one at the center of each end line of the claim.

The location monument on which this notice is posted is situated within Section 18, Township 11S, Range 26E, Gila Salt River Base and Meridian, Arizona and this claim encompasses portions of the following quarter section(s), section(s), Township(s) and Range(s) SW 1/4 SEC 18, T11S, R26E and SE 1/4 SEC 13, T11S, R25E

Gila Salt River Base and Meridian, Arizona.

The locality of this claim with reference to some natural object or permanent monument and additional information (if any) concerning its locality are as follows: ~1500 FT NNE OF SW CORNER SEC 18, T11S, R26E

_____ The above information is shown on the attached map.

DATED AND POSTED on the ground this 11th day of APRIL, 2019.

LOCATOR(s) AGENT

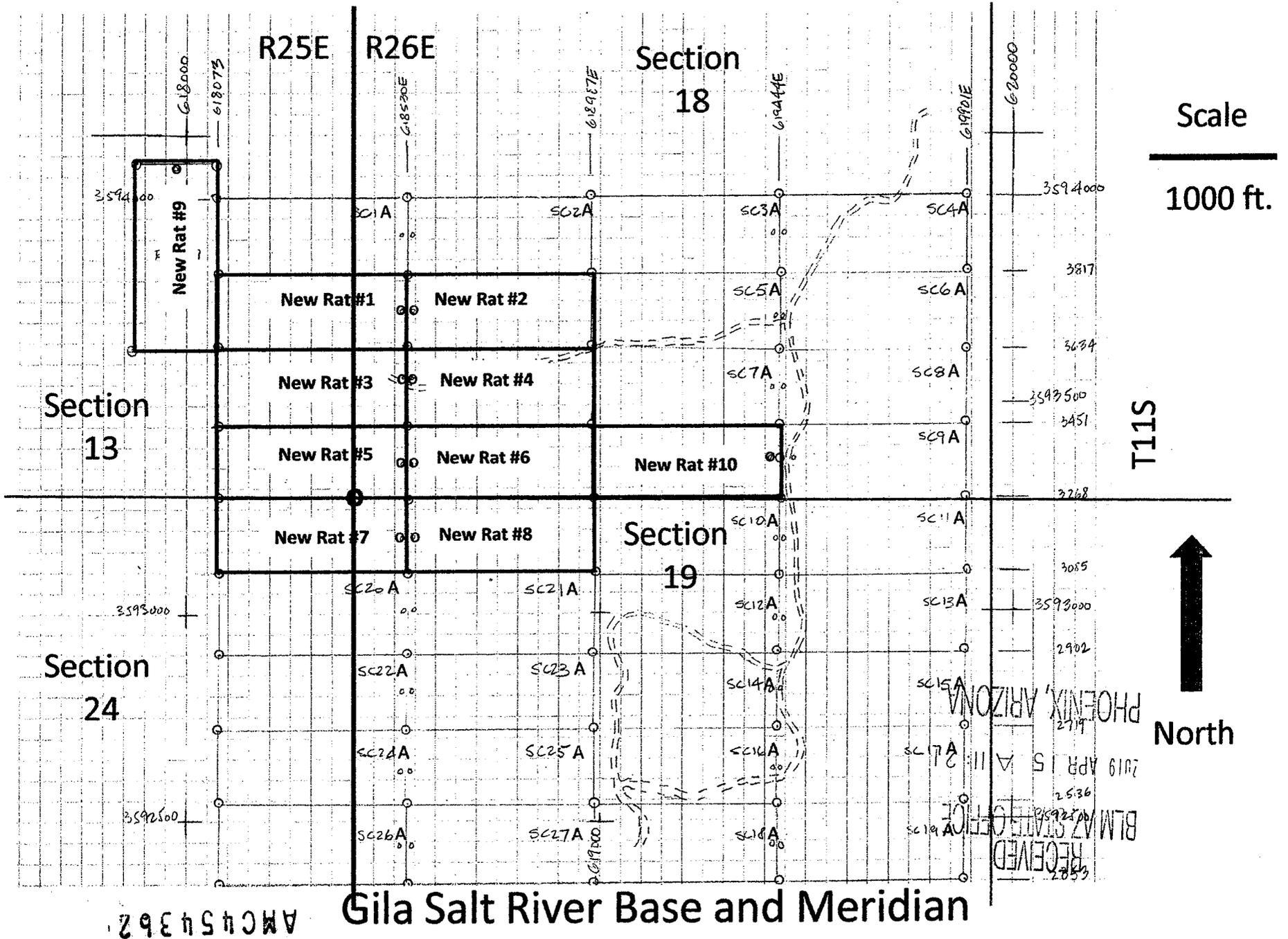
Print Name(s) GREGORY A. HAHN

Signature(s) [Handwritten Signature]

Form MCF100
Revised July 2014

AMC454362

New Rat #1-#10 Claim Map



LOCATION NOTICE FOR LODE MINING CLAIM

Amendment BLM Serial # _____
NOTICE IS HEREBY GIVEN that the NEW PAT# 2
_____ lode mining claim has been located
by SUMMIT MINERALS PARTNERSHIP whose current mailing
address is 3460 ELIOT ST.
DENVER, CO 80211-3247

RECEIVED
BLM AZ STATE OFFICE
2019 APR 15 A 11: 2
PHOENIX, ARIZONA
BLM
Date
Stamp

The general course of this claim is EAST-WEST and it is situated in GRAHAM
County, Arizona. This claim is 1500 feet in length and 600 feet in width.

20 Total Claim Acreage. This claim runs from the location monument on which this location notice
is posted on the centerline of the claim approximately 1490 feet in a EAST direction to the EAST
end line and 10 feet in a WEST direction to the WEST end line. This claim is marked by six
monuments, one at each corner and one at the center of each end line of the claim.

The location monument on which this notice is posted is situated within Section 18, Township 11S
_____, Range 26E, Gila Salt River Base and Meridian, Arizona and this claim encompasses portions
of the following quarter section(s), section(s), Township(s) and Range(s) SW 1/2 SEC 18, T11S, R26E

Gila Salt River Base and Meridian, Arizona.

The locality of this claim with reference to some natural object or permanent monument and additional information
(if any) concerning its locality are as follows: ~1550 FEET NNE OF SW CORNER SEC. 18,
T11S, R26E

_____ The above information is shown on the attached map.

DATED AND POSTED on the ground this 11th day of APRIL, 2019.

LOCATOR(s) AGENT

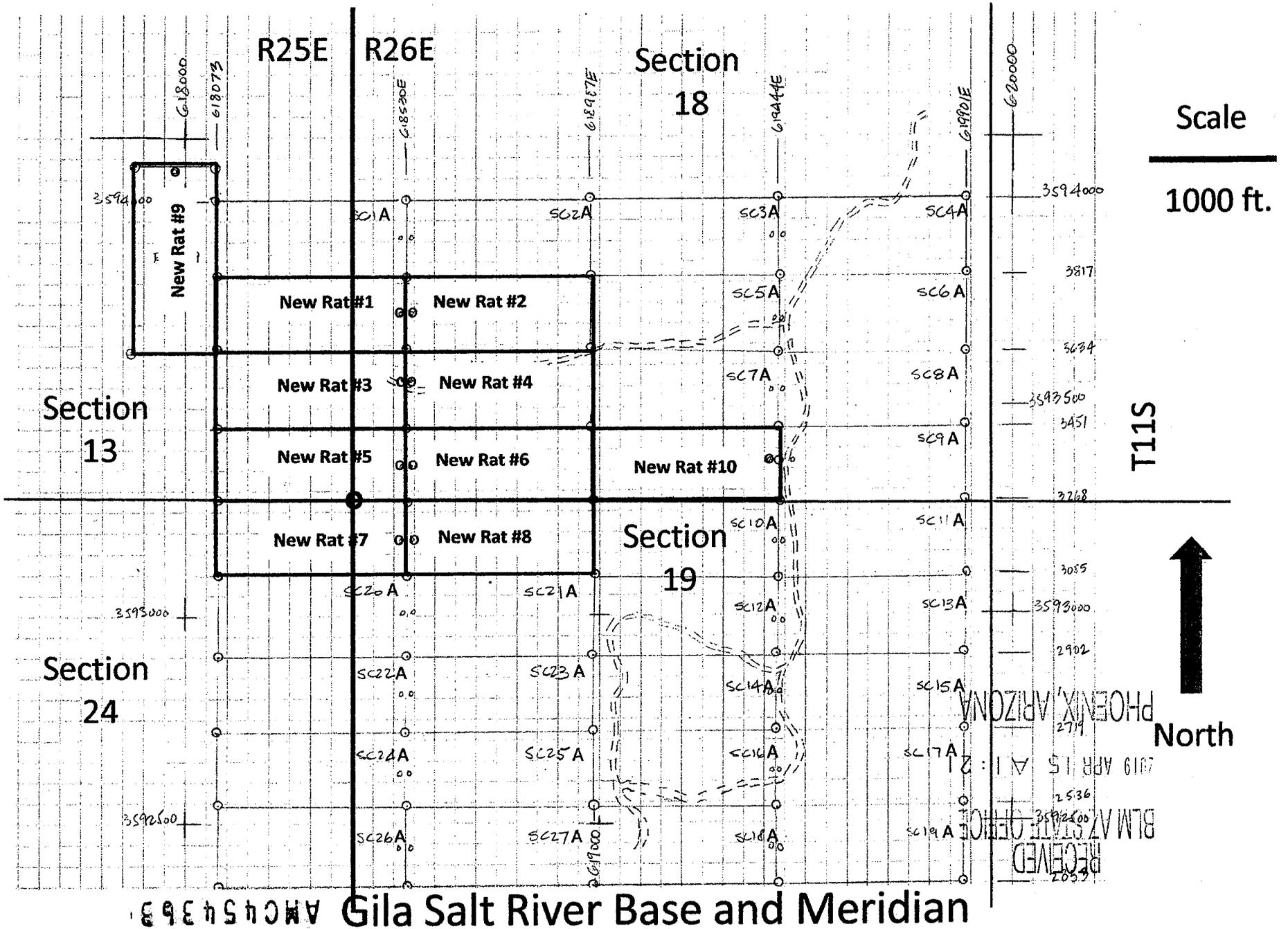
Print Name(s) GREGORY A. HAHN

Signature(s) *Gregory A. Hahn*

Form MCF100
Revised July 2014

AMC454363

New Rat #1-#10 Claim Map



LOCATION NOTICE FOR LODE MINING CLAIM

Amendment BLM Serial # _____

NOTICE IS HEREBY GIVEN that the NEW PAT # 3
_____ lode mining claim has been located
by SUMMIT MINERALS PARTNERSHIP whose current mailing
address is 3460 ELIOT ST.
DENVER, CO 80211-3247

RECEIVED
BLM AZ STATE OFFICE
PHOENIX, ARIZONA
APR 15 A 11:21

The general course of this claim is EAST - WEST and it is situated in GRAHAM
County, Arizona. This claim is 1500 feet in length and 600 feet in width.

20 Total Claim Acreage. This claim runs from the location monument on which this location notice
is posted on the centerline of the claim approximately 1490 feet in a WEST direction to the WEST
end line and 10 feet in a EAST direction to the EAST end line. This claim is marked by six
monuments, one at each corner and one at the center of each end line of the claim.

The location monument on which this notice is posted is situated within Section 18, Township 11S
26E, Range 26E, Gila Salt River Base and Meridian, Arizona and this claim encompasses portions
of the following quarter section(s), section(s), Township(s) and Range(s) SW 1/4 SEC 18, T11S, R26E
and SE 1/4 SEC. 13, T11S, R25E

Gila Salt River Base and Meridian, Arizona.

The locality of this claim with reference to some natural object or permanent monument and additional information
(if any) concerning its locality are as follows: ~950 FT NNE OF SW CORNER SEC 18, T11S
R26E

_____ The above information is shown on the attached map.

DATED AND POSTED on the ground this 11th day of APRIL, 2019.

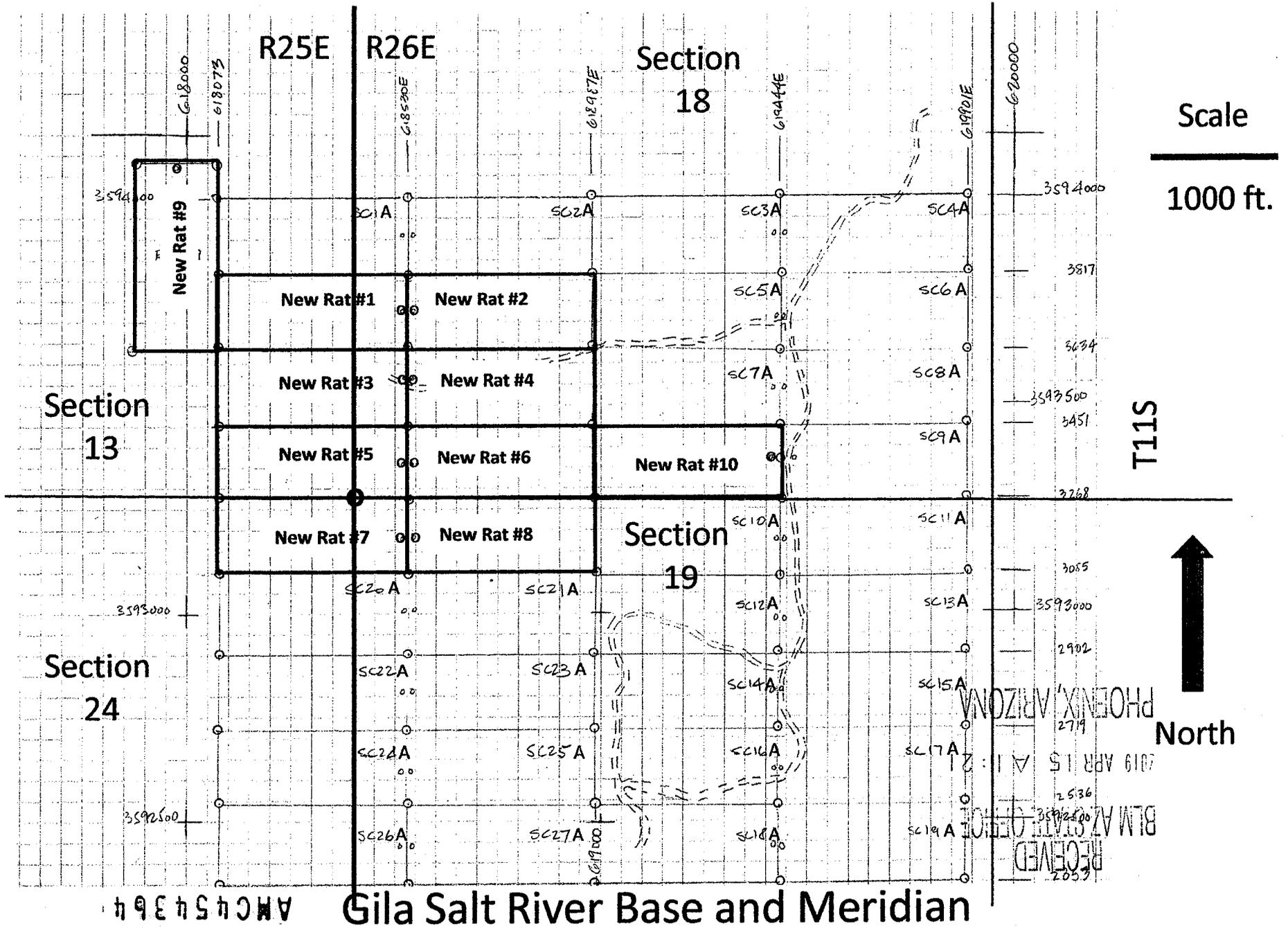
LOCATOR(s) AGENT

Print Name(s) GREGORY A. HAHN

Signature(s) [Handwritten Signature]

AMC454364

New Rat #1-#10 Claim Map



LOCATION NOTICE FOR LODE MINING CLAIM


Amendment BLM Serial # _____

NOTICE IS HEREBY GIVEN that the NEW RAT# 4

_____ lode mining claim has been located

by SUMMIT MINERALS PARTNERSHIP whose current mailing
address is 3460 ELIOT ST.

DENVER, CO 80211-3247



The general course of this claim is EAST-WEST and it is situated in GRAHAM

County, Arizona. This claim is 1500 feet in length and 600 feet in width.

20 Total Claim Acreage. This claim runs from the location monument on which this location notice
is posted on the centerline of the claim approximately 1490 feet in a EAST direction to the EAST
end line and 10 feet in a WEST direction to the WEST end line. This claim is marked by six
monuments, one at each corner and one at the center of each end line of the claim.

The location monument on which this notice is posted is situated within Section 18, Township 11S
_____, Range 26E, Gila Salt River Base and Meridian, Arizona and this claim encompasses portions
of the following quarter section(s), section(s), Township(s) and Range(s) SW 1/4 SEC 18, T11S, R26E

Gila Salt River Base and Meridian, Arizona.

The locality of this claim with reference to some natural object or permanent monument and additional information
(if any) concerning its locality are as follows: ~ 1000 FEET NINE OF SW CORNER SEC 18,
T11S, R26E

_____ The above information is shown on the attached map.

DATED AND POSTED on the ground this 11th day of APRIL, 2019.

LOCATOR(s) AGENT

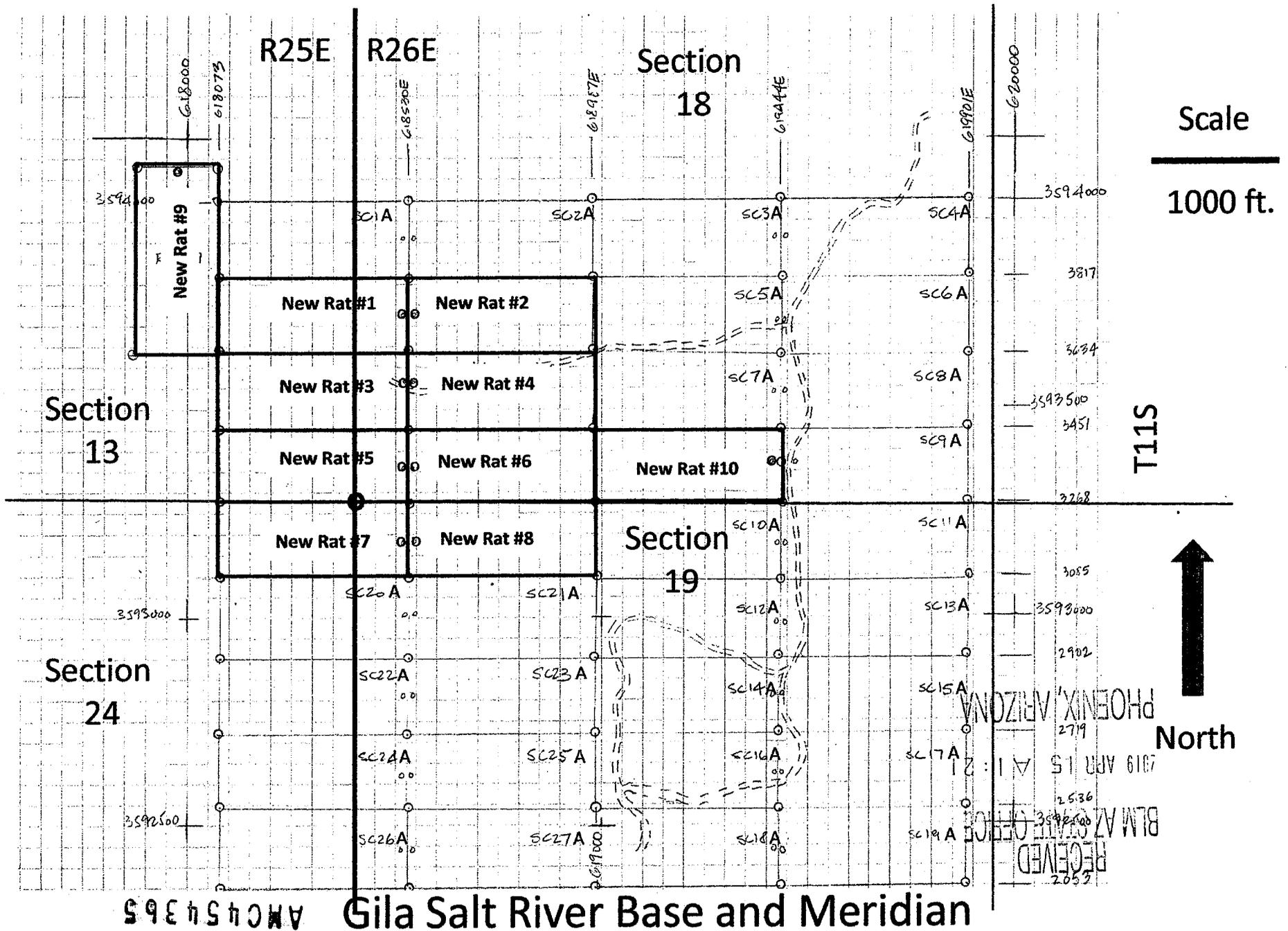
Print Name(s) GREGORY A. HAHN

Signature(s) [Handwritten Signature]

Form MCF100
Revised July 2014

AMC454365

New Rat #1-#10 Claim Map



Scale
1000 ft.

T11S



RECEIVED
BLM AZ STATE OFFICE
PHOENIX, ARIZONA
7:19 APR 15 2015

AMC454365

Gila Salt River Base and Meridian

LOCATION NOTICE FOR LODE MINING CLAIM

Amendment BLM Serial # _____
NOTICE IS HEREBY GIVEN that the NEW PAT# 5
_____ lode mining claim has been located
by SUMMIT MINERALS PARTNERSHIP whose current mailing
address is 3460 ELIOT ST.
DENVER, CO 80211-3247

RECEIVED
BLM AZ STATE OFFICE
2019 APR 15 A 11:21
PHOENIX, ARIZONA
BLM
Date
Stamp

The general course of this claim is EAST-WEST and it is situated in GRAHAM
County, Arizona. This claim is 1500 feet in length and 600 feet in width.

20 Total Claim Acreage. This claim runs from the location monument on which this location notice
is posted on the centerline of the claim approximately 1490 feet in a WEST direction to the WEST
end line and 10 feet in a EAST direction to the EAST end line. This claim is marked by six
monuments, one at each corner and one at the center of each end line of the claim.

The location monument on which this notice is posted is situated within Section 18, Township 11S
_____, Range 26E, Gila Salt River Base and Meridian, Arizona and this claim encompasses portions
of the following quarter section(s), section(s), Township(s) and Range(s) SW 1/4 SEC 18, T11S, R26E
and SE 1/4 SEC 13, T11S, R26E

Gila Salt River Base and Meridian, Arizona.

The locality of this claim with reference to some natural object or permanent monument and additional information
(if any) concerning its locality are as follows: 500 FEET NE OF SW CORNER SEC 18, T11S,
R26E

_____ The above information is shown on the attached map.

DATED AND POSTED on the ground this 11th day of APRIL, 2019.

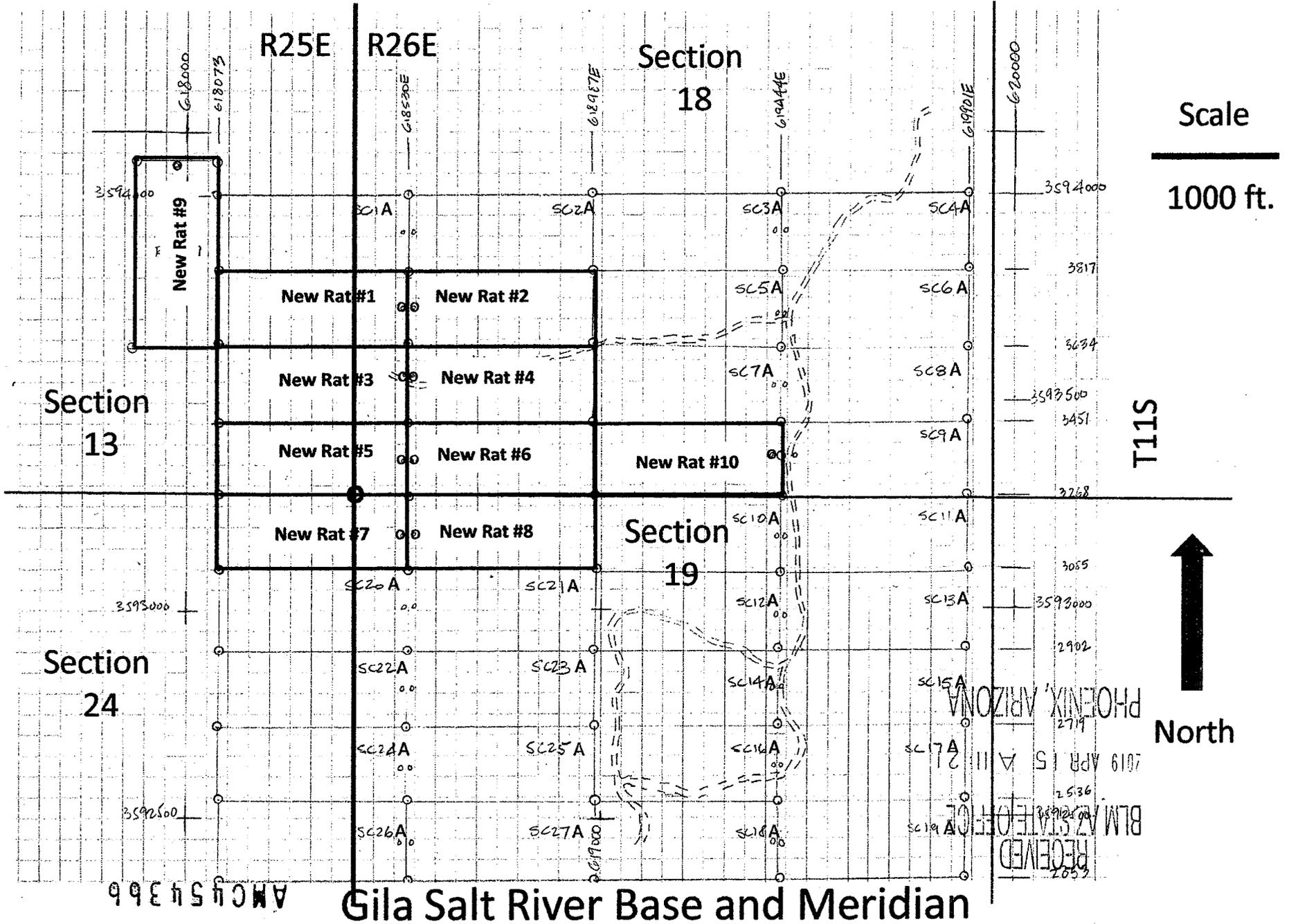
LOCATOR(s) AGENT

Print Name(s) GREGORY A. HAHN

Signature(s) [Handwritten Signature]

AMC454366

New Rat #1-#10 Claim Map



LOCATION NOTICE FOR LODE MINING CLAIM

Amendment BLM Serial # _____

NOTICE IS HEREBY GIVEN that the NEW RAT# 6
_____ lode mining claim has been located
by SUMMIT MINERALS PARTNERSHIP whose current mailing
address is 3460 ELIOT ST.
DENVER, CO 80211-3247

BLM
Date
Stamp

RECEIVED
BLM AZ STATE OFFICE
2019 APR 15 A 11:21
PHOENIX, ARIZONA

The general course of this claim is EAST - WEST and it is situated in GRAHAM
County, Arizona. This claim is 1500 feet in length and 600 feet in width.

20 Total Claim Acreage. This claim runs from the location monument on which this location notice
is posted on the centerline of the claim approximately 1490 feet in a EAST direction to the EAST
end line and 10 feet in a WEST direction to the WEST end line. This claim is marked by six
monuments, one at each corner and one at the center of each end line of the claim.

The location monument on which this notice is posted is situated within Section 18, Township 11S
_____, Range 26E _____, Gila Salt River Base and Meridian, Arizona and this claim encompasses portions
of the following quarter section(s), section(s), Township(s) and Range(s) SW 1/4 SEC. 18, T 11S,
R 26E

Gila Salt River Base and Meridian, Arizona.

The locality of this claim with reference to some natural object or permanent monument and additional information
(if any) concerning its locality are as follows: ~550 FEET NE OF SW CORNER SEC. 18
T 11S, R 26E

_____ The above information is shown on the attached map.
DATED AND POSTED on the ground this 11th day of APRIL, 2019.

LOCATOR(s) AGENT

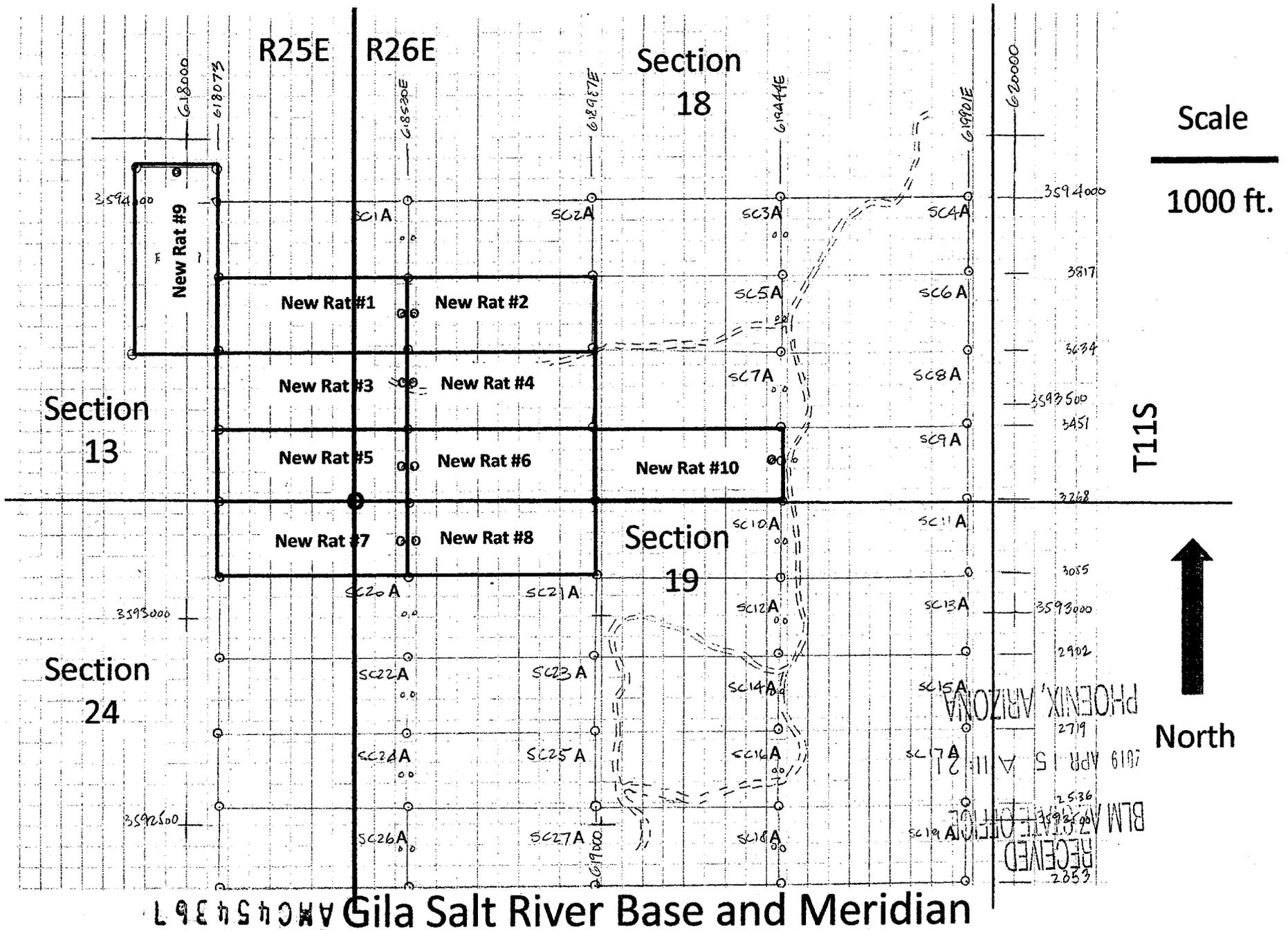
Print Name(s) GREGORY A. HAHN

Signature(s) *Gregory A. Hahn*

Form MCF100
Revised July 2014

AMC454367

New Rat #1-#10 Claim Map



01546

LOCATION NOTICE FOR LODE MINING CLAIM

Amendment BLM Serial # _____

NOTICE IS HEREBY GIVEN that the NEW PAT # 7
_____ lode mining claim has been located
by SUMMIT MINERALS PARTNERSHIP whose current mailing
address is 3460 ELIOT ST.
DENVER, CO 80211-3247

RECEIVED
BLM AZ STATE OFFICE
2019 APR 15 A 11:21
PHOENIX, ARIZONA
BLM
Date
Stamp

The general course of this claim is EAST-WEST and it is situated in GRAHAM
County, Arizona. This claim is 1500 feet in length and 600 feet in width.

20 Total Claim Acreage. This claim runs from the location monument on which this location notice
is posted on the centerline of the claim approximately 1490 feet in a WEST direction to the WEST
end line and 10 feet in a EAST direction to the EAST end line. This claim is marked by six
monuments, one at each corner and one at the center of each end line of the claim.

The location monument on which this notice is posted is situated within Section 19, Township 11S
_____, Range 26E, Gila Salt River Base and Meridian, Arizona and this claim encompasses portions
of the following quarter section(s), section(s), Township(s) and Range(s) NW 1/4 SEC 19, T11S, R26E
and NE 1/4 SEC 24, T11S, R26E

Gila Salt River Base and Meridian, Arizona.

The locality of this claim with reference to some natural object or permanent monument and additional information
(if any) concerning its locality are as follows: ~500 FEET SE OF SW CORNER SECTION 19
T11S, R26E

_____ The above information is shown on the attached map.

DATED AND POSTED on the ground this 11th day of APRIL, 2019.

LOCATOR(s) AGENT

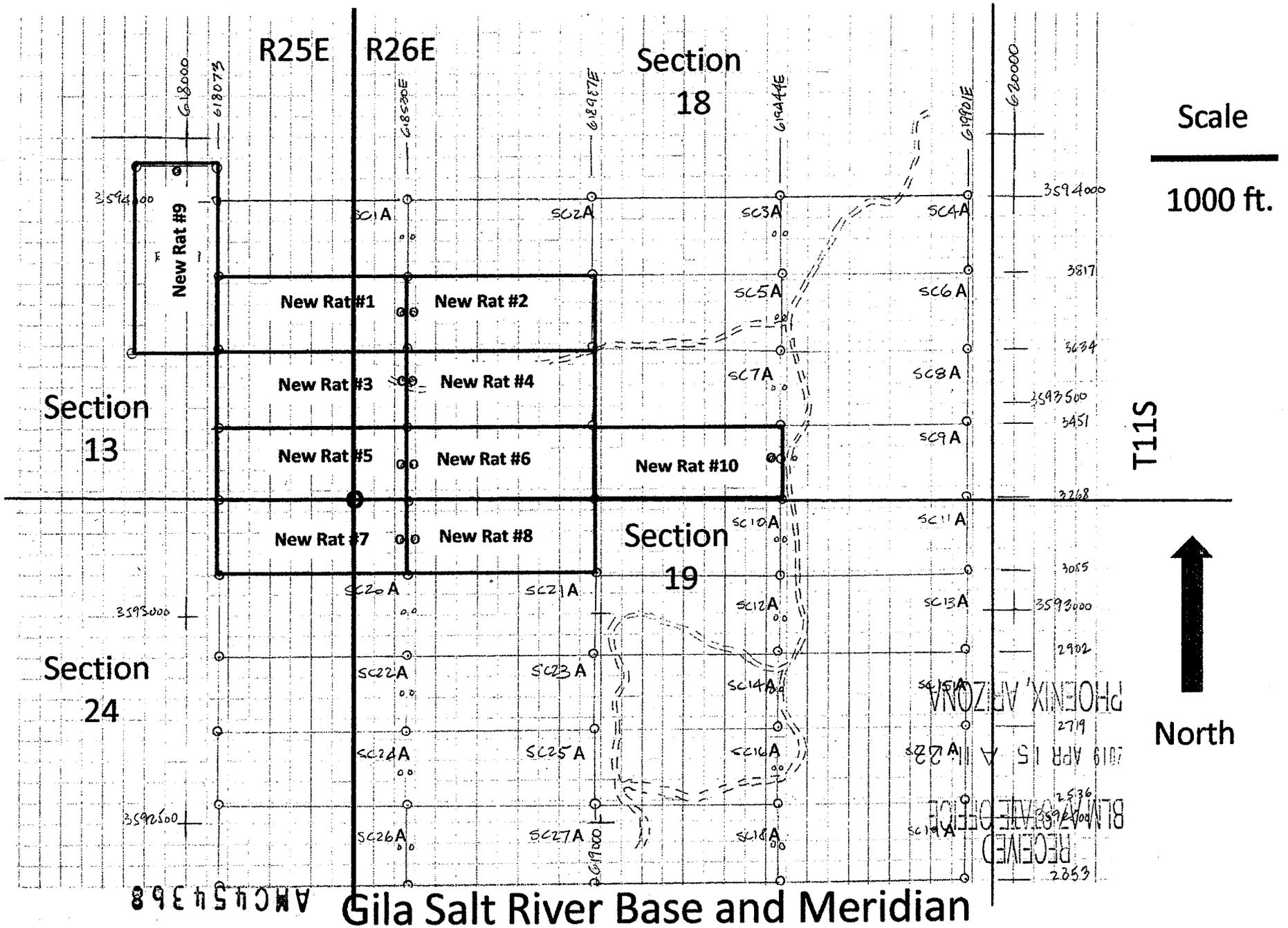
Print Name(s) GREGORY A. HAHN

Signature(s) [Signature]

Form MCF100
Revised July 2014

AMC454368

New Rat #1-#10 Claim Map



LOCATION NOTICE FOR LODE MINING CLAIM

Amendment BLM Serial # _____

NOTICE IS HEREBY GIVEN that the NEW PAT # 8
_____ lode mining claim has been located
by SUMMIT MINERALS PARTNERSHIP whose current mailing
address is 3460 ELIOT ST.
DENVER, CO 80211-3247

RECEIVED
BLM AZ STATE OFFICE
PHOENIX, ARIZONA
2019 APR 15 A 11:22
BLM
Date
Stamp

The general course of this claim is EAST-WEST and it is situated in GRAHAM
County, Arizona. This claim is 1500 feet in length and 600 feet in width.

20 Total Claim Acreage. This claim runs from the location monument on which this location notice
is posted on the centerline of the claim approximately 1490 feet in a EAST direction to the EAST
end line and 10 feet in a WEST direction to the WEST end line. This claim is marked by six
monuments, one at each corner and one at the center of each end line of the claim.

The location monument on which this notice is posted is situated within Section 19, Township 11S
_____, Range 26E, Gila Salt River Base and Meridian, Arizona and this claim encompasses portions
of the following quarter section(s), section(s), Township(s) and Range(s) NW 1/4 SEC 19, T11S, R26E

Gila Salt River Base and Meridian, Arizona.

The locality of this claim with reference to some natural object or permanent monument and additional information
(if any) concerning its locality are as follows: 1550 FEET SE OF SW CORNER SEC 18, T11S,
R26E

_____ The above information is shown on the attached map.

DATED AND POSTED on the ground this 11th day of APRIL, 2019.

LOCATOR(s) AGENT

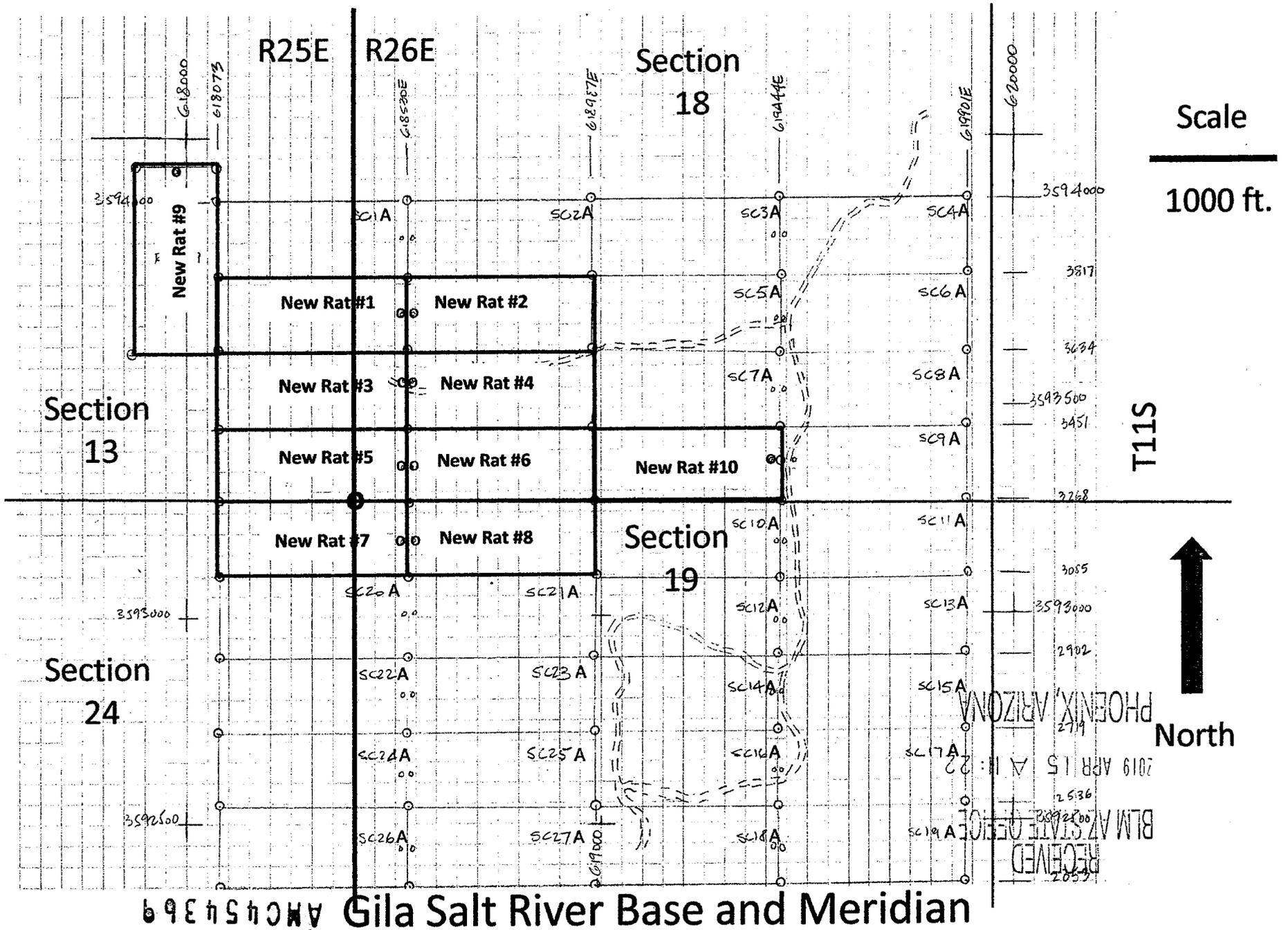
Print Name(s) GREGORY A. HAHN

Signature(s) [Handwritten Signature]

Form MCF100
Revised July 2014

AMC454369

New Rat #1-#10 Claim Map



61548

LOCATION NOTICE FOR LODE MINING CLAIM

Amendment BLM Serial # _____

NOTICE IS HEREBY GIVEN that the NEW RAT# 9
_____ lode mining claim has been located
by SUMMIT MINERALS PARTNERSHIP whose current mailing
address is 3460 ELIOT ST.
DENVER, CO 80211-3247

BLM Date Stamp	PHOENIX, ARIZONA	2019 APR 15 A 11:22	RECEIVED
		BLM AZ STATE OFFICE	

The general course of this claim is NORTH-SOUTH and it is situated in GRAHAM
County, Arizona. This claim is 1500 feet in length and 600 feet in width.

20 Total Claim Acreage. This claim runs from the location monument on which this location notice
is posted on the centerline of the claim approximately 1490 feet in a SOUTH direction to the SOUTH
end line and 10 feet in a NORTH direction to the NORTH end line. This claim is marked by six
monuments, one at each corner and one at the center of each end line of the claim.

The location monument on which this notice is posted is situated within Section 13, Township 11S
_____, Range 2SE _____, Gila Salt River Base and Meridian, Arizona and this claim encompasses portions
of the following quarter section(s), section(s), Township(s) and Range(s) SE 1/4 and NE 1/4 SEC. 13,
T 11S, R 2SE

Gila Salt River Base and Meridian, Arizona.

The locality of this claim with reference to some natural object or permanent monument and additional information
(if any) concerning its locality are as follows: 12900 FEET NW OF SW CORNER SEC 18
T 11S, R 26E

_____ The above information is shown on the attached map.

DATED AND POSTED on the ground this 11th day of APRIL, 2019.

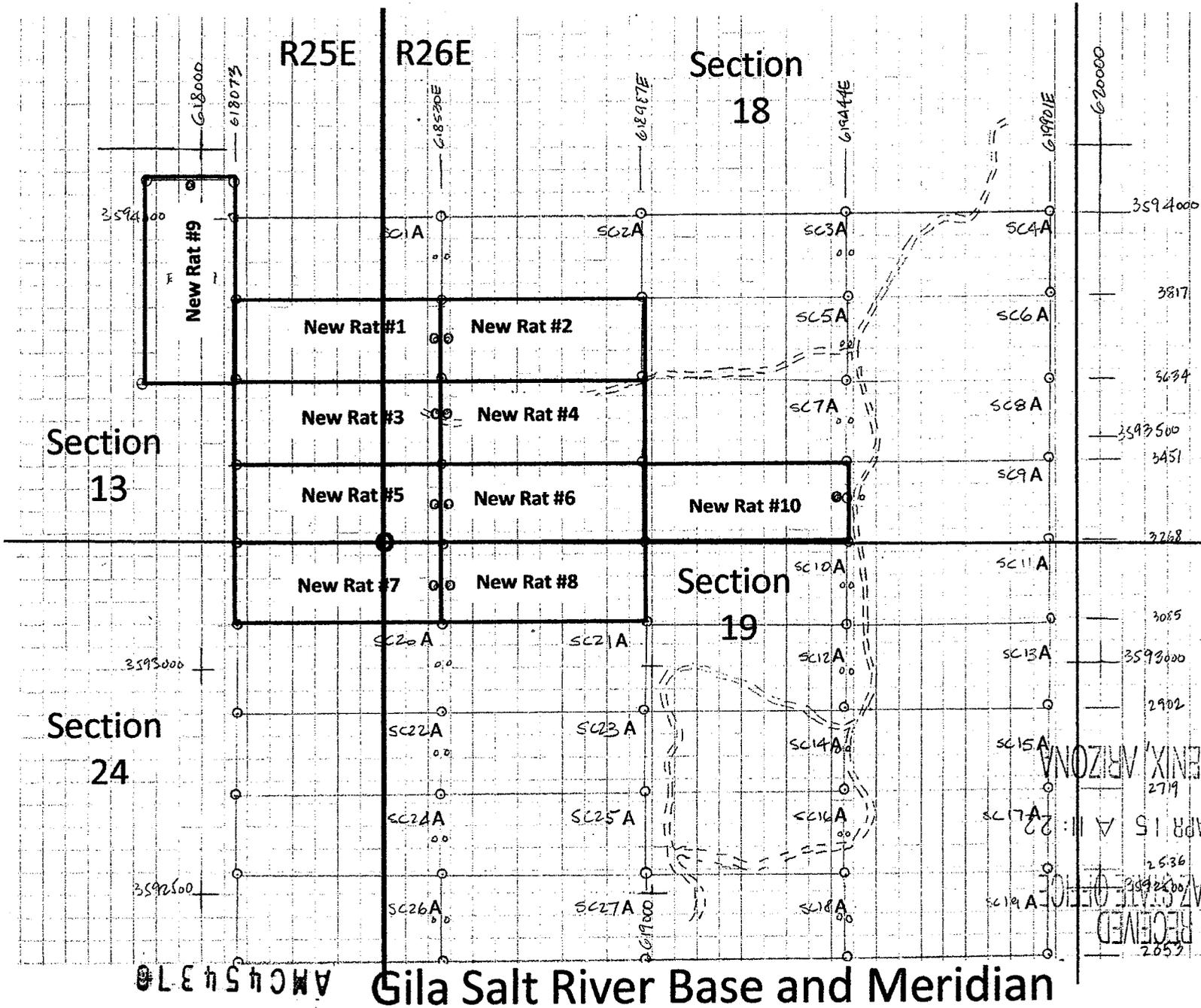
LOCATOR(s) AGENT

Print Name(s) GREGORY A. HAHN

Signature(s) *Gregory A. Hahn*

AMC454378

New Rat #1-#10 Claim Map



Scale

 1000 ft.

T11S



RECEIVED
 BLM AZ STATE OFFICE
 2019 APR 15 A 11:22
 PHOENIX, ARIZONA
 2719

AMC 454370

LOCATION NOTICE FOR LODE MINING CLAIM

Amendment BLM Serial # _____

NOTICE IS HEREBY GIVEN that the NEW PAT # 10

_____ lode mining claim has been located

by SUMMIT MINERALS PARTNERSHIP whose current mailing
address is 3460 ELIOT ST.

DENVER, CO 80211-3247

The general course of this claim is EAST-WEST and it is situated in GRAHAM

County, Arizona. This claim is 1500 feet in length and 600 feet in width.

20 Total Claim Acreage. This claim runs from the location monument on which this location notice
is posted on the centerline of the claim approximately 1490 feet in a WEST direction to the WEST
end line and 10 feet in a EAST direction to the EAST end line. This claim is marked by six
monuments, one at each corner and one at the center of each end line of the claim.

The location monument on which this notice is posted is situated within Section 18, Township 15
_____, Range 26E _____, Gila Salt River Base and Meridian, Arizona and this claim encompasses portions
of the following quarter section(s), section(s), Township(s) and Range(s) SW 1/4 and SE 1/4 SEC 18,
T11S, R26E

Gila Salt River Base and Meridian, Arizona.

The locality of this claim with reference to some natural object or permanent monument and additional information
(if any) concerning its locality are as follows: ~3350 FEET EAST OF SW CORNER SEC 18,
T11S, R26E

_____ The above information is shown on the attached map.

DATED AND POSTED on the ground this 11th day of APRIL, 2019.

LOCATOR(s) AGENT

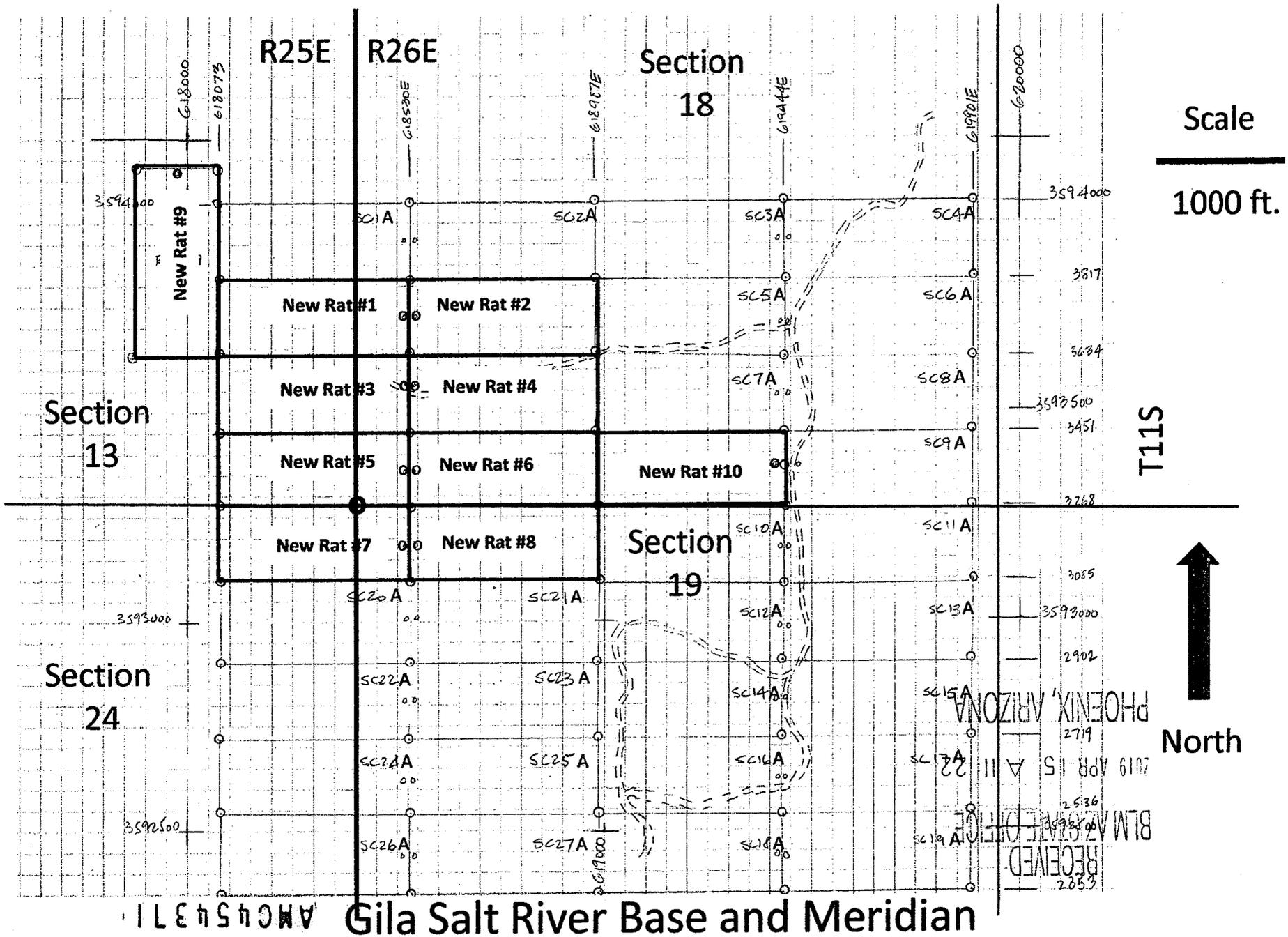
Print Name(s) GREGORY A. HAHN

Signature(s) *Gregory A. Hahn*

RECEIVED
BLM AZ STATE OFFICE
2019 APR 15 A 11:22
PHOENIX, ARIZONA
BLM
Date
Stamp


AMC454371

New Rat #1-#10 Claim Map



Scale
1000 ft.

T11S



RECEIVED
BLM STATE OFFICE
PHOENIX, ARIZONA
APR 15 2019

AMC 454371

Gila Salt River Base and Meridian

LR2K Home CR-24



LR2000 Internal

CR Geographic Report with Land

[Download User Guide \(pdf\)](#)

Purpose: This report produces a geographic listing of case information based on retrieval by Meridian/Township/Range. This report format will display the case type, case disposition, meridian, township, range, section, survey type, survey number, surface management agency, pending actions, serial number, and total case acres.

To refresh the query, do a **Ctrl-R**. It resets the page and clears any criteria fields that may have entries.



No Results

The specified criteria didn't result in any data. This is often caused by applying filters and/or selection steps that are too restrictive or that contain incorrect values. Please check your analysis filters and selection steps, and try again. The filters or selection steps currently being applied are shown below.

Filters

Disposition is equal to **AUTHORIZED, CANCELLED, EXPIRED, PENDING, REJECTED, RELINQUISHED, WITHDRAWN**
and Meridian Township Range Section is equal to **14 0110S 0250E 013**
and Admin State is equal to **AZ**

[Return](#) - Refresh

LR2K Home CR-24



LR2000 Internal

CR Geographic Report with Land

[Download User Guide \(pdf\)](#)

Purpose: This report produces a geographic listing of case information based on retrieval by Meridian/Township/Range. This report format will display the case type, case disposition, meridian, township, range, section, survey type, survey number, surface management agency, pending actions, serial number, and total case acres.

To refresh the query, do a **Ctrl-R**. It resets the page and clears any criteria fields that may have entries.



No Results

The specified criteria didn't result in any data. This is often caused by applying filters and/or selection steps that are too restrictive or that contain incorrect values. Please check your analysis filters and selection steps, and try again. The filters or selection steps currently being applied are shown below.

Filters

Disposition is equal to **AUTHORIZED, CANCELLED, EXPIRED, PENDING, REJECTED, RELINQUISHED, WITHDRAWN**
and Meridian Township Range Section is equal to **14 0110S 0260E 018**
and Admin State is equal to **AZ**

[Return - Refresh](#)

LR2K Home CR-24



LR2000 Internal

CR Geographic Report with Land

Download User Guide (pdf)

Purpose: This report produces a geographic listing of case information based on retrieval by Meridian/Township/Range. This report format will display the case type, case disposition, meridian, township, range, section, survey type, survey number, surface management agency, pending actions, serial number, and total case acres.

To refresh the query, do a **Ctrl-R**. It resets the page and clears any criteria fields that may have entries.



No Results

The specified criteria didn't result in any data. This is often caused by applying filters and/or selection steps that are too restrictive or that contain incorrect values. Please check your analysis filters and selection steps, and try again. The filters or selection steps currently being applied are shown below.

Filters

Disposition is equal to **AUTHORIZED, CANCELLED, EXPIRED, PENDING, REJECTED, RELINQUISHED, WITHDRAWN**
and Meridian Township Range Section is equal to **14 0110S 0260E 019**
and Admin State is equal to **AZ**

Return - Refresh

LR2K Home CR-24



LR2000 Internal

CR Geographic Report with Land

Download User Guide (pdf)

Purpose: This report produces a geographic listing of case information based on retrieval by Meridian/Township/Range. This report format will display the case type, case disposition, meridian, township, range, section, survey type, survey number, surface management agency, pending actions, serial number, and total case acres.

To refresh the query, do a **Ctrl-R**. It resets the page and clears any criteria fields that may have entries.

No Results

The specified criteria didn't result in any data. This is often caused by applying filters and/or selection steps that are too restrictive or that contain incorrect values. Please check your analysis filters and selection steps, and try again. The filters or selection steps currently being applied are shown below.

Filters

Disposition is equal to **AUTHORIZED, CANCELLED, EXPIRED, PENDING, REJECTED, RELINQUISHED, WITHDRAWN**
and Meridian Township Range Section is equal to **14 0110S 0250E 024**
and Admin State is equal to **AZ**

Return - Refresh

